

Agenda

1. Presentation

- Introductions
- Overview and Process
- Proposed Project Ideas

2. Town Hall Meeting

LWRP Proposed Projects

Overview and Process

What is a Local Waterfront Revitalization Program (LWRP)?

Sponsored by NYS Department of State, the LWRP is both a plan and a program.

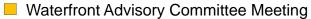
- Locally prepared land and water use plan for a community's natural, public, working or developed waterfront.
- Organizational structure, local laws, projects and ongoing partnerships that implement the planning document
- Coordinates state/federal actions needed to help the community achieve its vision

Why Update the Croton-on-Hudson LWRP Now?

- Last update occurred in 1992, much has changed in the Village since then:
 - Most goals of the existing LWRP have been met
 - Update of community policies and projects is needed
 - Changed regulatory environment (e.g. FEMA flood maps) needs to be reflected

Overview and Process

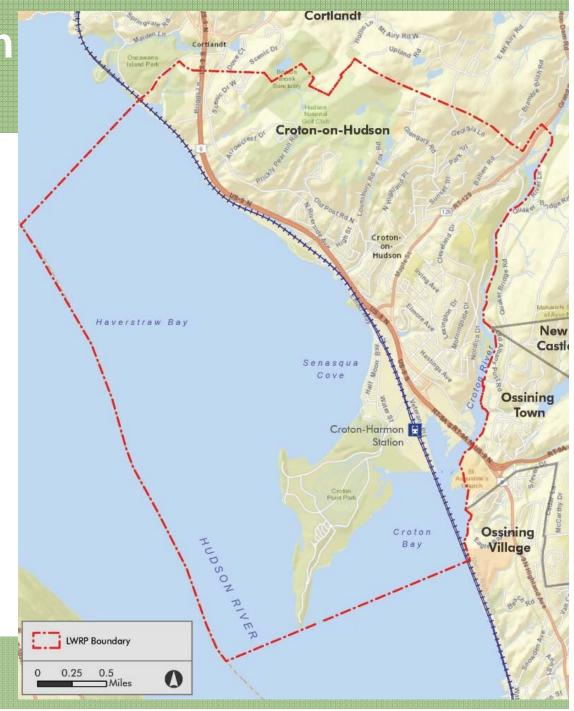
Task	Jan	Feb	Mar	Apr	May	Jun	Jul	Aug	Sep	Oct	Nov
Phase 1: LWRP											
Task 1.1: Project Kickoff Meeting											
Task 1.2: Community Outreach Process and Plan											
Task 1.3: LWRP Section I: Local Waterfront Revitalization Area Boundary		5									
Task 1.4: LWRP Section II: Inventory and Analysis											
Task 1.5: First Public Workshop											
Task 1.6: LWRP Section III: Local Waterfront Revitalization Policies											
Task 1.7: LWRP Section IV: Proposed Land and Water Uses and Proejcts											
Task 1.8: Second Public Workshop											
Task 1.9: Section V: Techniques for Local Implementation of the Program											
Task 1.10: Section VI: Federal and State Actions and Programs Likely to Affect Implementation of the LWRP											
Task 1.11: Section VII: Local Commitment and Consultation											
Phase 2: SEQR											
Task 2.1: LWRP Section VII: Determination of Significance and Compliance with SEQRA											
Task 2.1.1: Prepartion of Full EAF and Attachments											
Task 2.1.1: Preparation of EAF Part 2 and SEQR Determination											
Phase 3: Review and Adoption											
Task 3.1: Draft LWRP Amendment											
Task 3.2: Public Hearing											
Task 3.3: Final LWRP Amendment											







Croton-on-Hudson LWRP Boundary





LWRP Planning Areas

- Hudson Riverfront Section
- Upper Village/Harmon Section
- North End Section
- Croton River Basin Section



Proposed future land use, water use and redevelopment projects

Public and private projects, programs and development proposals that affect land use and support the Village's goals in improving the waterfront


Can promote implementation by assisting the Village in applying for grants

Implemented projects from 1992 LWRP include:

- Croton River Gorge Trail
- Croton Landing Park
- Echo Canoe Launch
- Stormwater management improvements
- Comprehensive Plan




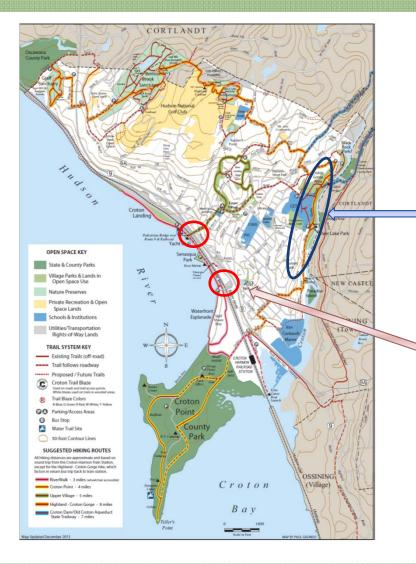
Croton River Gorge Trail



Echo Canoe Launch

Ensure maintenance of New Croton Dam conservation flow





Undertake management and capital improvement plan for Village parks, trails and open spaces

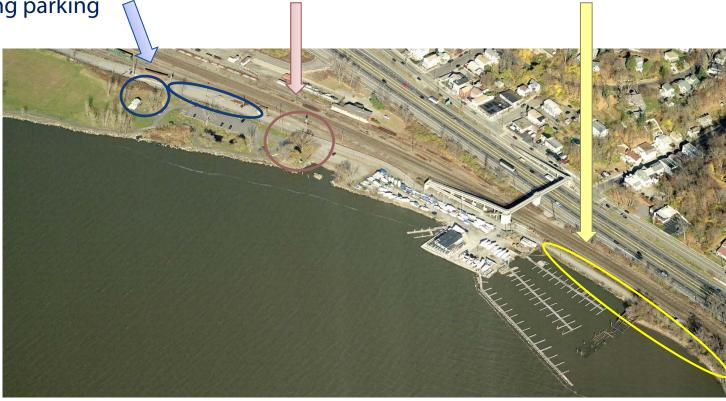
Address drainage systems that lead to erosion on steep slopes

Facilitate improved access to waterfront in Riverside Avenue/ Municipal Place/Brook Street areas

Coordinate with CSX on potential areas for expanded Croton Landing parking

Facilitate Croton
Yacht Club/Croton
Landing improvements

Improve riprap along Hudson River



Relocate Village DPW facility

Promote future expansion of Echo Canoe Launch

Facilitate upgrades to catch basins and outfalls to address floatables in Croton Bay





Develop plan for future use of Gouveia Park





For more information:

Sign in to get email updates

Visit the Village of Croton-on-Hudson website for updates:

http://www.crotononhudson-ny.gov/

Attend future public sessions

A public hearing will be held in the fall...stay tuned for time and place

Town Hall Discussion

Questions and Comments?